



Fiftieth Anniversary of the first INTEGRATED CIRCUIT






Ever wanted to be an air traffic controller? This will let you experience it all – from the comfort of your PC!









Every now and then, though, something comes along that leaves us open-mouthed. Gobsmacked, even.

For example, Google Earth (and its latest variant, Google Streetview) was/is such a program. I don't know about you but I still find the sheer concept of it absolutely amazing.

Well, now there's another piece of software (or more correctly, software **and** hardware) which has left all of us here saying "WOW!" (capital letters intended!).

It's called AirNav Radar Box

As the package says, it's the closest you can be to real world aviation without leaving your computer chair. If you are at all interested in aviation (and even if you're not!) we're sure you will agree with our first reaction. WOW!

Let's see if we can paint a picture for you.

We'll imagine great-aunt Mabel is flying from her home in the far north of Scotland to sunny Sydney to spend some time with you. She's sent you her itinerary, telling you each of the flights she's catching: from her home town of Wick to Edinburgh on RyanAir, from Edinburgh to London (Heathrow) on British Airways then from London to Australia on Qantas via the Kangaroo Route of Bahrain, Singapore and Sydney.

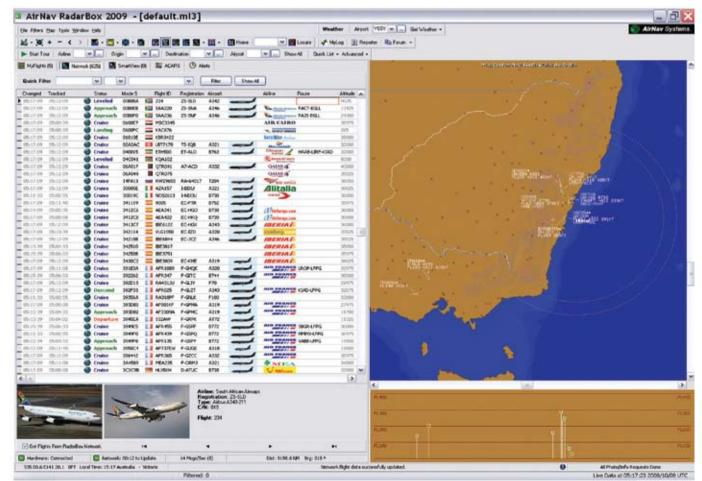
Of course, you can see from her itinerary (or look up on the web) the (hopeful?) departure and arrival times of each flight.

But with AirNav Radar Box and your PC, you can see so much more. You can "track" great-aunt Mabel all the way, knowing precisely where she is at any time.

You can "zoom in" on any or all of these airports and see each flight's progress on a "radar" screen, with virtually all of the information an air traffic controller at each of those locations: its exact location, the aircraft identification, aircraft type (even, in most cases, with a photograph of the actual aircraft, not just an aircraft of the same type), its heading, its height, its rate of climb or descent. . . just about everything.

Click on any of the airports along the way and you can follow great-aunt Mable's progress all the way! Or you can store great-aunt Mable's flight details and AirNav Radar Bpx will alert you when it finds the flight.

You'll even know that great-aunt Mable's flight is running late (or early) as it approaches Sydney, probably even before the Captain has told great-aunt Mable and the other passengers – so you could delay your journey to Sydney



A quiet afternoon in south-east Australia, as shown by the screen at right. Perhaps this is more a limitation of the antenna's field of view, being somewhat blocked in the direction of Sydney airport. Compare that with the screen of London Heathrow on the laptop at right – and again, this was a relatively quiet time!

siliconchip.com.au



International Airport until the last minute and therefore avoid the huge parking charges!

Impressed? We were! But how much more impressed would you be if we told you that you could do this from any location in the world, for (almost!) any location in the world?

But wait, there's more – so much more. Want to explore the world of aviation? You can look up data for any (well, we believe all identified) commercial airports in the world and get the same information a pilot gets: length of runway, VOR, NDB, FIX, airways and ATC boundaries, weather. (If you don't know what those abbreviations and terms mean, you'll learn very quickly!)

Incidentally, they stand for/mean:

VOR – VHF omni range (ground-based radio navigation aid);

NDB - non-directional (radio) beacon,

FIX – position of an aircraft on its flight route;

Airway – approved flight route;

ATC – air traffic control.

Weather? Ummm . . .

There's also more than a million map locations including detailed shore lines, country boundaries, elevations, roads and much more. A 3D, multi-window display on your PC lets you select multiple features at the one time.

We found looking at the "radar screen" window for an airport like Sydney fascinating. Then we changed to airports such as London Heathrow, Chicago O'Hare and Atlanta Hartsfield-Jackson.

As three of the busiest airports in the world, the amount of air traffic around them was simply unbelievable. Those air traffic controllers might be highly paid – but they're worth every cent and then some!

What's In the box?

There's a small (105 x 125 x 22mm) aluminium "Radar-Box" which contains all the electronics, a USB cable, a short (~300mm) 1090MHz vertical wire antenna with magnetic base and (we presume) a ground-plane baseplate plus a CD containing the RadarBox Software. There is no power supply, because none is needed - RadarBox gets its power via the USB interface.

Setting up the AirNav

There can't be anything simpler: plug the antenna lead into the SMC socket on the back of the RadarBox (it works best close to a window and better still if that window is oriented somewhat in the direction of the nearest major airport, then connect the USB cable between the RadarBox and any vacant USB slot on your PC.

Next, run and install the software from the CD provided. We found quite a delay (maybe a minute or so) from the time we activated the AirNav RadarBox – perhaps it takes that time to receive information from around the world. The first time you run the software, it will interrogate you for password and username which will be supplied at time of purchase

Once it's running, you can start tracking flights in real time! There's no power switch; the RadarBox will spring into life as soon as it's plugged in to the USB port.

How it works

AirNav Radar Box operates in two ways.

First, in real time, the receiver picks up data from aircraft using ADS-B (Automatic dependent surveillance-broadcast – see the panel "what is ADS-B) within range of the simple antenna and displays their data on the PC screen. Without you even being aware of it, this information is also relayed via the 'net to all other AirNav Radar Box users

Second, delayed by about five minutes for security reasons (we won't mention the "T" word) similar information is obtain from the many thousands of AirNav Radar Boxes around the world. In many ways, it's similar to peer-to-peer file sharing works, relying on the fact that at any time of the day or night, there will be many computers on around the world with an AirNav Radar Box receiving data. However, it doesn't rely on a connection to another computer; instead all data is sent to a central AirNav server.

After being processed and passing some validation algo-

What is ADS-B

As we explained, the AirNav RadarBox relies on commercial aircraft transmitting and ADS-B signal. But what is ADS-B and how does it work?

First, to set the record straight, it has nothing whatsoever to do with ADSL as applies to broadband – it's an unfortunate co-incidence of acronyms. ADS-B, which stands for Automatic dependent surveillance-broadcast, is a form of air navigation assistance and safety aid for both pilots and air traffic controllers – and now anyone with a suitable receiver and software.

It is similar to the Automatic Identification System (AIS) now becoming widely used in commercial shipping.


Unlike conventional radar, ADS-B can also work at low altitudes and on the ground, so that it can be used to monitor traffic on the taxiways and runways of an airport. It's also effective in remote areas or in mountainous terrain where there is no radar coverage, or where radar coverage is limited.

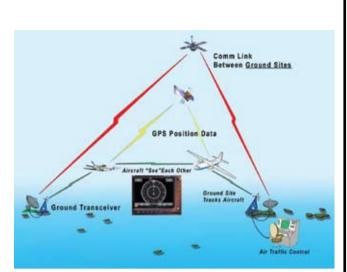
One of the greatest benefits of ADS-B is its ability to provide the same real-time information to both pilots in aircraft cockpits and ground controllers, so that for the first time, they can both "see" the same data.

Unlike an aircraft transponder, which transmits its aircraft identification when it receives a radio (or more usually radar) signal, the ADS-B transmits its information via a digital data link without any prompting – and often (ADS-B data is updated several times per second).

Furthermore, it works out its own positional information, speed, altitude, etc, to a large degree independently of the aircraft navigation system, from the GPS (global positioning system) satellite signals which we are all becoming very much more aware of, given the plethora of GPS receivers now on the market.

Given the fact that GPS is now routinely accurate to just a couple of metres or so – and in aircraft, flying closer to the satellites without any obstructions, this accuracy would be at its maximum – the ADS-B data is very accurate indeed.





ADS-B offers increased, timely information for both pilots and air traffic controllers, increasing safety for all aircraft. (Courtesy ADS-B Technologies LLC).

An important factor is that this data is transmitted without any interaction by the pilot or crew – in fact, in an ADS-B system the crew has no input whatsoever.

Pilots in the cockpit see the traffic on a Cockpit Display of Traffic Information (CDTI). Controllers on the ground can see the ADS-B targets on their regular traffic display screen, along with other radar targets.

ADS-B provides traffic information to pilots that is currently unavailable to them. Because the system has an effective range of more than 150 miles, ADS-B provides a much greater margin in which to implement conflict detection and resolution than is available with any other system.

Pilots and controllers using ADS-B data will be able to determine not only the position of conflicting traffic, but will clearly see the traffic's direction, speed, and relative altitude. As the conflicting traffic turns, accelerates, climbs, or descends, ADS-B will indicate the changes clearly and immediately.

A plane equipped with ADS-B can theoretically fly closer to other aircraft because the locating data is more accurate and more real-time. Therefore the controller does not have to factor in as much a margin for error.

Its name comes from its components: it's **Automatic** – It's always ON and requires no operator intervention; it's **Dependent** – it depends on an accurate GPS signal for position data; it provides "radar-like" **Surveillance** services; and it continually **Broadcasts** aircraft position and other data to any aircraft, or ground station equipped to receive ADS-B.

There are 57 ADS-B receivers at 28 ground stations around Australia. Indeed, Australia (along with the US) was the first country to trial and later implement ADS-B.

There is considerable discussion (argument?) at the moment about ADS-B being extended to GA (General Aviation) aircraft; the most telling is the cost (around \$10,000 plus installation) and annual maintenance for the private aircraft owner.

rithms the data is stored on a queue for server upload. This is where the five-minute delay is built in.

The AirNav server processes up to 10,000 flight messages per second in peak periods. Data is then organized and properly processed (to add to each flight and aircraft as many details as possible - aircraft type, registration flight routing, photos) and an output file is created. Each connected AirNav Radar box computer can then download the updated list of network flights. This list often has more than 500 flights worldwide, with the list is growing daily as AirNav Radar Box gets more popular.

So instead of just "seeing" flights in and around your airport, you can "see" flights in and around the majority of world's major airports.


Data and reports can be exported directly from the system in XML, text and PDF and screen shots/logs can be sent automatically to other AirNav Radar Box users.

Where from, how much

The Australian distributors for the AirNav Radar Box are Hometech Consulting, PO Box 2110, Wattletree Road LPO, East Malvern, Vic 3145.

At time of going to press, (early October), the Australian dollar was in meltdown which made quoting a firm price rather difficult (in just one day the dollar had depreciated more than 4c!). However, Hometech's John Parncutt told us that he would try to hold the price at \$960 for as long as possible, assuming the dollar stayed somewhere close to its present level.

Filtered: 0



.	Decision Actants (C) (M) (STE Registration (STE Registration (STE Registration (STE Registration (STE Registration) (STE Regist	Files Ron Accast 0 0724 AS20 AS20] BovA	Promit Oracle	 Advance Advance Advance Control Control	15 145 3		Squad	k Consiny	Flying Dver	Lathats Longits	
gin w	Decision Actants (C) (M) (STE Registration (STE Registration (STE Registration (STE Registration (STE Registration) (STE Regist	Files Ron Accast 0 0724 AS20 AS20	August	Primit DarkLin -	 Advance Advance Advance Control Control	H	ldg (Rat	Squad	t Company			
Saudifiere (2) 20 w 2 00005 S Plip 000054 S L 000054 S L 000055 S 2 000055 S 2 0000	ACARS () M M M M M M M M M M M M M	Aloss Film Film Ron Aecualt 8724 A320 A320] BovA	Atine Roze	Allude C	15 145 3			k Concurry			
Made 5 Fig 000054 Fig 004244 Fig 004244 Fig 04005 E1 04005 E1 04005 E1 04005 E1 04005 E1 04005 E1	(M) (M) (K) (K) (K) (K) (K) (K) (K) (K	Film Rot Alcout 1 8734 A520 A240	-	Antine Route Destance (DC)-(444)	27575 1				IL Concerny			
Mode S Fig C0006A J C00404 J C00404 J C00404 J C00404 J C04005 J C04005 J C04005 J C04005 J C04005 J	to D Registual US35 ON-449 A275 TS-360 17347 TS-387 H501 ET-ALD	Rot Avout 1 8734 - A320 A240	-	Antine Route Destance (DC)-(444)	27575 1				8. Company			
Mode S Fig C0006A J C00404 J C00404 J C00404 J C00404 J C04005 J C04005 J C04005 J C04005 J C04005 J	to D Registual US35 ON-449 A275 TS-360 17347 TS-387 H501 ET-ALD	Rot Avout 1 8734 - A320 A240	-	Antine Route Destance (DC)-(444)	27575 1				t Company			
0200564 3 JF 028254 23 LA 028256 23 LB 040015 22 E1 064024 3 Q	4275 CH-APD A275 TS-IND 1/247 TS-INP HOLL ET-ALD	A326 A329	-	Inter CO-9991	27575 1				E Company			
	A275 TS-IND 17247 TS-INP HOIL ET-ALD	A309 A309	=			122						
00005 2000 040005 2000 064004 2000	1001 ET-4LD	A200	-	STREET THE NAME					Jel type	Atlantic Open	\$104.0316 W001	
040005 = E1 064024 = Q1	HOIL ET ALD						0 171	4210	Nouvelate	Saud Anabia	10153.2 80171	
064024 📓 Q		\$763	-	Education of	1010 4		NE 768	1357	Nouvelle	Aurore	404752.5 82055 825006.9 W077	
	R804 AP-AOI		-	QAIAR			120 0		Ethiopion Arlines Optiar Airweste	Yargata Saud Anabia	127 CL2 89472	
				GALLE OF			26 10		Quitar Newson	Saud Analia	107 20.2 85-63	
OACDAF - A				Avianca			28-0	6040	And reside	Heryland	\$120 13.7 W0751	
241147 = 8		A340 -	-	mental			20 0	4014	Daris	Atlantic Ocean	Autor Inc. 40 Weeks	
243104 - 10	A Contraction of the second second	Sector States and Sector States		-XIME-	26278		75 1921	7747	Settar	Engand	1633L5 W0012	
			-	Catala				2612	Air Berlin	Genery		
			-	germanunge	7/000				Constantings			
			_	Unitere				0026		Garmany		
			-	C Latitude KATL-COOP	27000 1	104	0 905	6603	Lufthenes	Connectiout	\$143 26.0 W072 (0.9 6723.:
306476 🗮 D.	HT14 D-Aligk	A240 .	_	C Luthana EDON-RIMA	580 5	141 1	29. 1704	4017	Luftheres	Horning Japan	\$20 45.8 £140.2	5 4290
306864 📑 Du	CIGA-C CREH	A233	-	C Latitures Head ODH-CODF	37975	437	120 0	2040	Lufthanas	Pledhomanean Sea	100244 80040	.1 0232.2
DCX508 🗮 DX	PHED D-ADIX	A308		G Latruma	29575	522 1	75 TH	1994	Luftwee	Correctiout	\$46 47.8 W070 F	14578 0.0
306605 📑 04	HIME D-APE	A100	-	G Latrianas	22968	489	0. #1		Lufthance	Pleidbare annan Sea	\$100 PLA KOULS	5 8038.4
400150 III AF	1300 VP-800	4119	-	STRUCTURE LEND-LUEE	32000 4	405 0	47 8	4406	Averaffait - Russian Antines	Poland	\$50 44.6 BDD1 2	1.0440.1
4804C7 181 BA	WHEA G-BALY	1244	-	instances and	29425 5	100 1	1157	44/15	British Asways	Waitington	4148 38.4 W121	1.1 6825.2
480533 HE PC	A2140 G-0000	0 8752	_	@ First Cloker	20800	494	93 8	2014	First Choice Armeys	Germany	Avec 12.6 \$2009 1	15 8903.4
400580 11 10	OFIN GOAX	8763	-	C Hernal Coll	145 1	100 1	51 -040	2713	Hy/Transl Anvates	Engand	151 20.0 W002	1.1158 9.1
400307 18 00	30519 G-00KJ	2752	_	_ XD // K_	\$475		0 80	7956	DHL Cargo	England	1052 49.4 W0011	1.0000 1.0
480417 11 70	DHIM GPCLA	8752	-		10025	187	126 0	4771	Thomas Cook Altines	Prates	\$140 DELL #002 L	13 9170.2
40056A 141 TO	WWW. G-POLD	8752	_	Change Code	20002 4	480 1	14 0	2456	thomas Cook As/avez	Autona	540 43.6 £025 5	7 0664.1
480567 141 80	TING C-BHANE	8782		-37//2	26476	100	176 -054	4123	EHE Cargo	Genearly	4/62 27.2 8008-4	1.8 8947.4
48036A 🗰 80	38009 G-0MRH				31575	545	62 1216	2213	DHL Cargo	England		
40068A HI TO	CHERK G-VOED	A330	-	Chomai Coll	34800 4	(38)	54 0	2514	HyTraval Airways	Garmany	8251 22.0 8008.0	12 8998.4
400500 ML PC	AIZED G-OOAE	E ADES		Tinat Choky	24000	182 3	0 01		First Choice Annaya	Hediten arean Sea	ADD 21-3 \$2015 1	.0 0222.+
		8762	_	S Therman Coult	26800 4	108	17 1218		Thomas Cook Alifans	Pledkenateer Sea	100 11.2 8008.3	1.3 81454
				Unand	20000 +			0236	(benearly (bitama Arma)	Rey	445-53.7 £011 4	.0 0052.1
			_	Ballion of Street.	3700) 5	102	73.0	2301	Baltah Airways			
				@ First Choice		182 4	100 10	4306	First Charge Arrengel	Sotland		
				"E filteratio flatforme			0					6736.2
			-									
			-	Jet2.com				5466		England		
			-									
400129 141 52	000# 6-CB.0	8733										
	a second			Jet2.com	3225 1	195	61 -421	19412	Dail Group Fiz	Scotland	8/58/52.1 W0011	2
	SC4882 Test S SC3824 TestS SC3824	Schtlift Image: Restants Schtlift Schtlift Schtlift	SC482 BRAILS D-ARRE P36 SCREA GAMSS D-ARRE P36 SCREA GAMSS D-ARRE P38 SCREA GAMSS D-ARRE P38 SCREA GAMSS D-ARRE ASE SCREA GAMSS D-ARRE ASE SCREA GAMSS D-ARRE ASE SCREA GAMSS D-ARRE ASE SCREA D-ARRE CARRE DARRE SCREA SCREA CARRE DRRE SCREA D-ARRE <th>Schells Image: Biological Schells Participal Schells Participal Schells Schells Marting Dockson Participal Schells Participal Schells Participal Schells Schells Marting Dockson Participal Schells Participal Schells Participal Schells Schells Marting Dockson Participal Schells Participal Schells Participal Schells Schells Marting Dockson Schells Participal Schells Participal Schells Schells Schells Schells Schells Participal Schells Participal Schells Schells Schells Schells Schells Participal Schells Participal Schells Schells Schells Schells Schells Participal Schells Participal Schells Schells Schells</th> <th>Control Extent Statute SCHEF4 Senters Schemistry SCHEF4 Senters Schemistry SCHEF4 Schemistry Sch</th> <th>Schells Mithelik Point Schells <thschells< th=""> <thschells< th=""> <ths< th=""><th>Schells Mithelik Physic Phy</th><th>Control Mathematical Mathematical</th><th>Control Methods is 0-Metho Point Control Monocle is 0-Metho Point SCARDER Methods Address Point Scando Scando<th>Schells Mithelia Politik <</th><th>Control Figure 1 Figure 1</th><th>Control Filteration States S</th></th></ths<></thschells<></thschells<></th>	Schells Image: Biological Schells Participal Schells Participal Schells Schells Marting Dockson Participal Schells Participal Schells Participal Schells Schells Marting Dockson Participal Schells Participal Schells Participal Schells Schells Marting Dockson Participal Schells Participal Schells Participal Schells Schells Marting Dockson Schells Participal Schells Participal Schells Schells Schells Schells Schells Participal Schells Participal Schells Schells Schells Schells Schells Participal Schells Participal Schells Schells Schells Schells Schells Participal Schells Participal Schells Schells Schells	Control Extent Statute SCHEF4 Senters Schemistry SCHEF4 Senters Schemistry SCHEF4 Schemistry Sch	Schells Mithelik Point Schells Schells <thschells< th=""> <thschells< th=""> <ths< th=""><th>Schells Mithelik Physic Phy</th><th>Control Mathematical Mathematical</th><th>Control Methods is 0-Metho Point Control Monocle is 0-Metho Point SCARDER Methods Address Point Scando Scando<th>Schells Mithelia Politik <</th><th>Control Figure 1 Figure 1</th><th>Control Filteration States S</th></th></ths<></thschells<></thschells<>	Schells Mithelik Physic Phy	Control Mathematical Mathematical	Control Methods is 0-Metho Point Control Monocle is 0-Metho Point SCARDER Methods Address Point Scando Scando <th>Schells Mithelia Politik <</th> <th>Control Figure 1 Figure 1</th> <th>Control Filteration States S</th>	Schells Mithelia Politik <	Control Figure 1 Figure 1	Control Filteration States S

There's an enormous amount of information presented on each flight, from its status, ID, the aircraft type and registration, airline, altitude, heading, vertical rate, squawk, the company flying, where it is at the moment . . . and much more!

Live Data at 01:16:51 2006/10/09 UTC